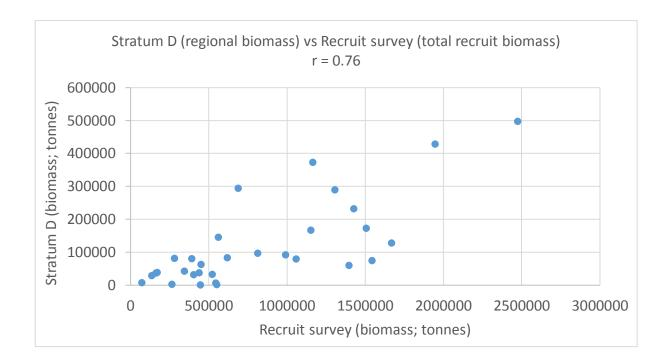
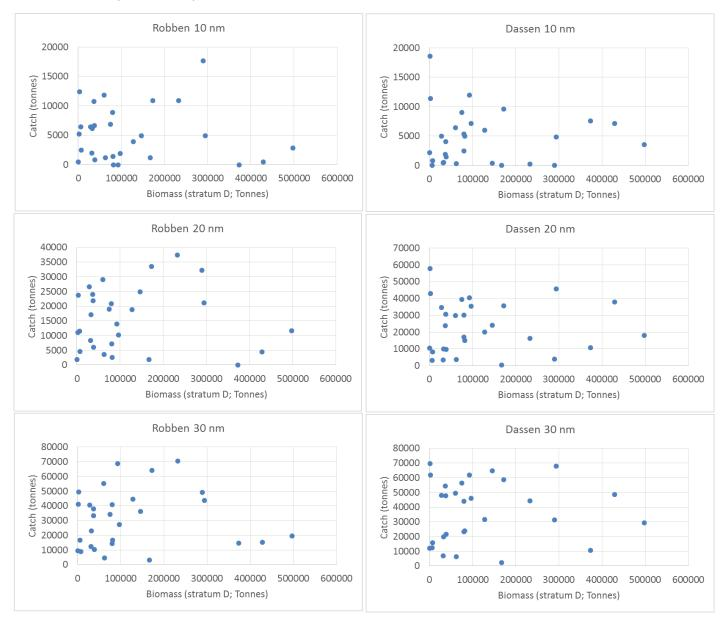
## Correlation plots requested

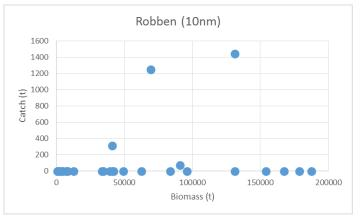
1) Anchovy recruit survey estimate (Orange River to Cape Infanta) vs Regional biomass estimate (Stratum D; Cape Columbine to Cape Point)

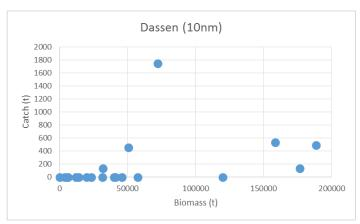


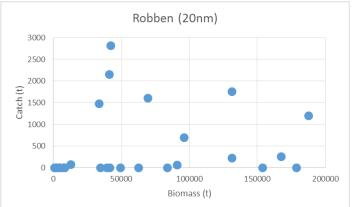
## 2) Catch around Robben and Dassen vs regional biomass (Stratum D) between 1 April and 30 September only

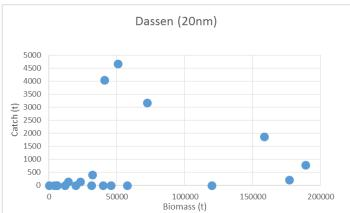


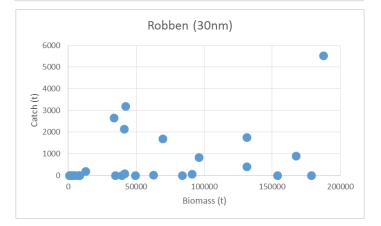
3) Average catch (over the days the small boat surveys took place) around Robben and Dassen vs small boat survey biomass

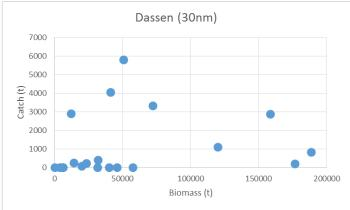




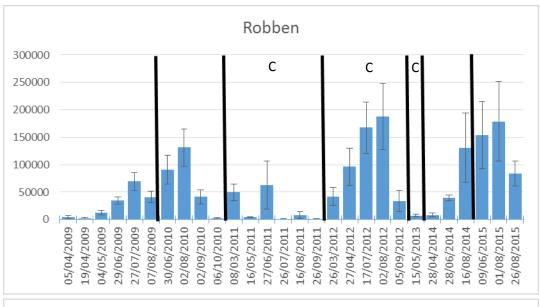


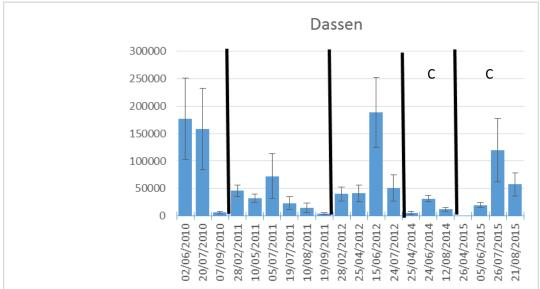






## 4) Small boat survey estimates (and timing); C = closed to fishing





## Reference Maps

